











The overall aim of this research was to investigate the ability of a generalised GIS methodology to quantify coastal dynamics at different locations with anthropogenic debris.











Monkey Island



Colac Bay



Fortrose



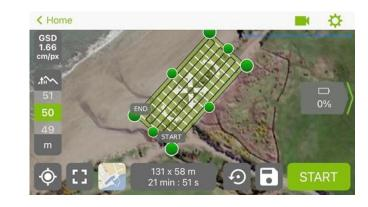
Porpoise Bay

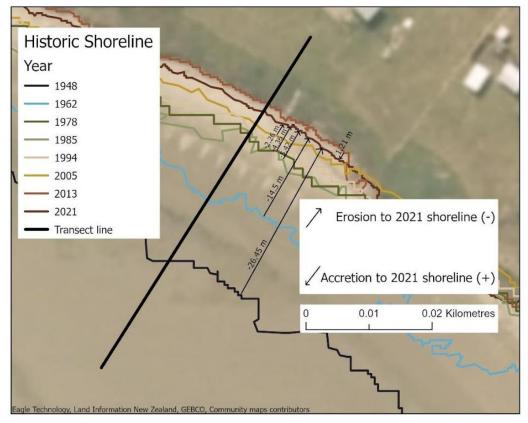








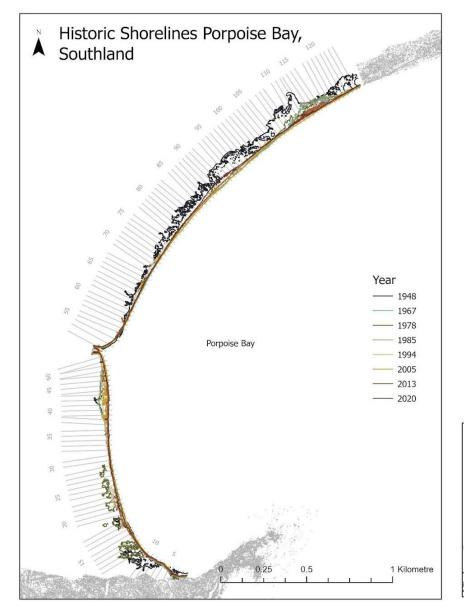


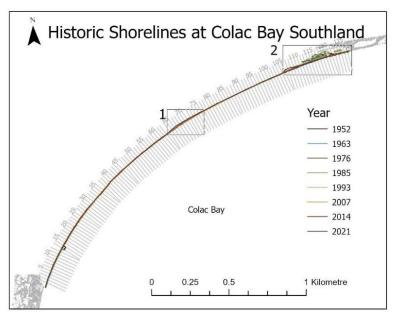


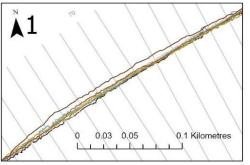


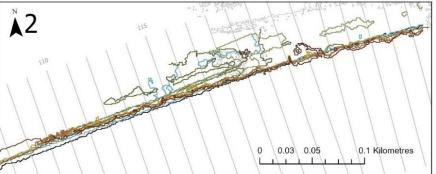


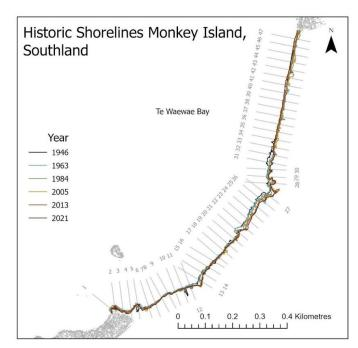
Historic Shorelines

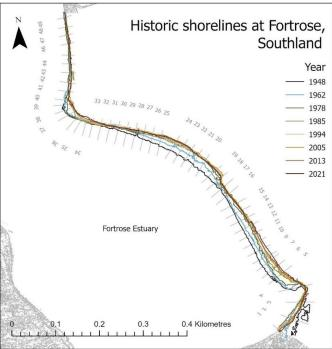




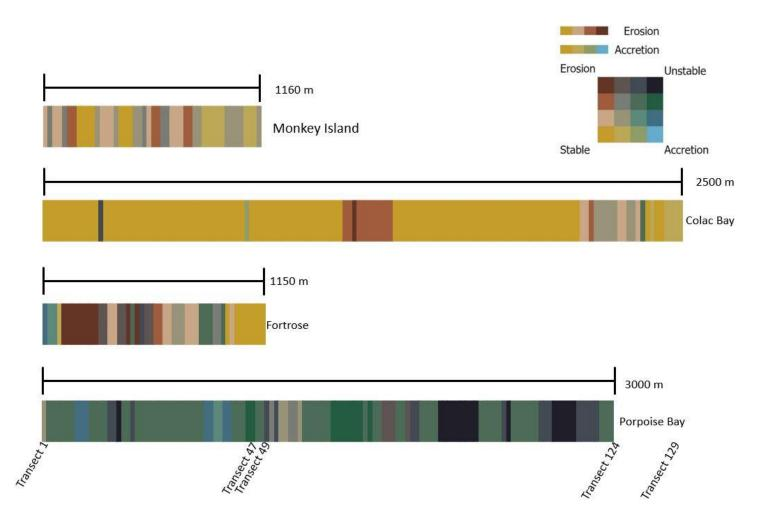


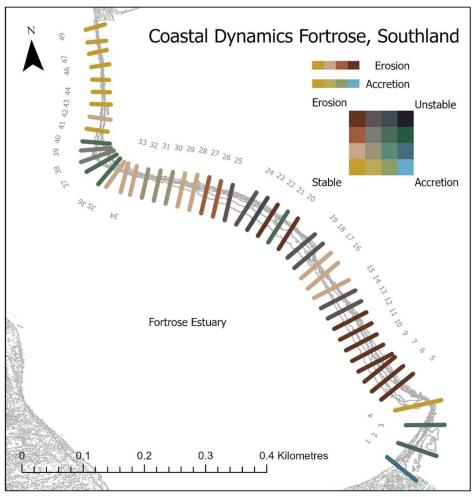




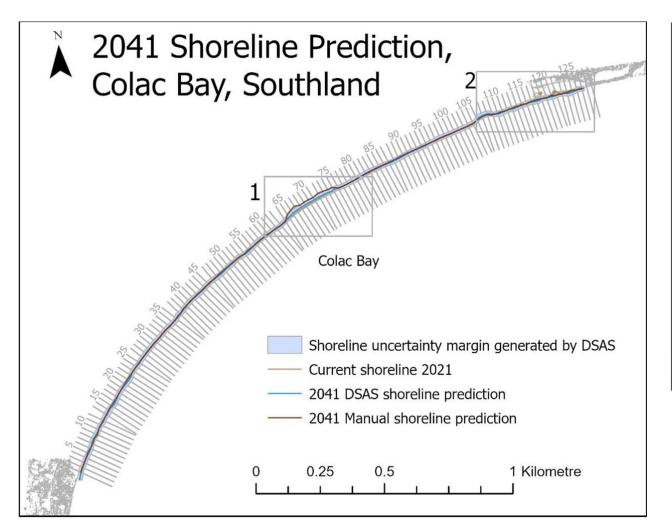


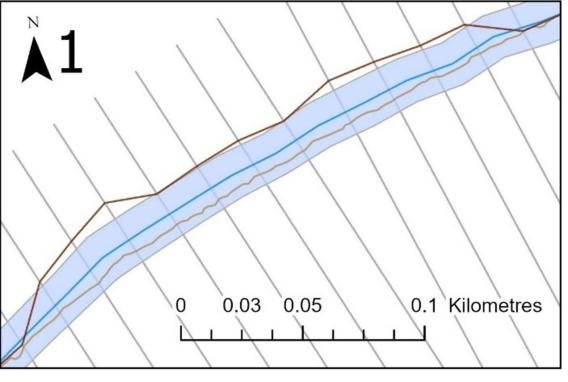
Coastal Dynamics





Predictions





Volumetric Change

