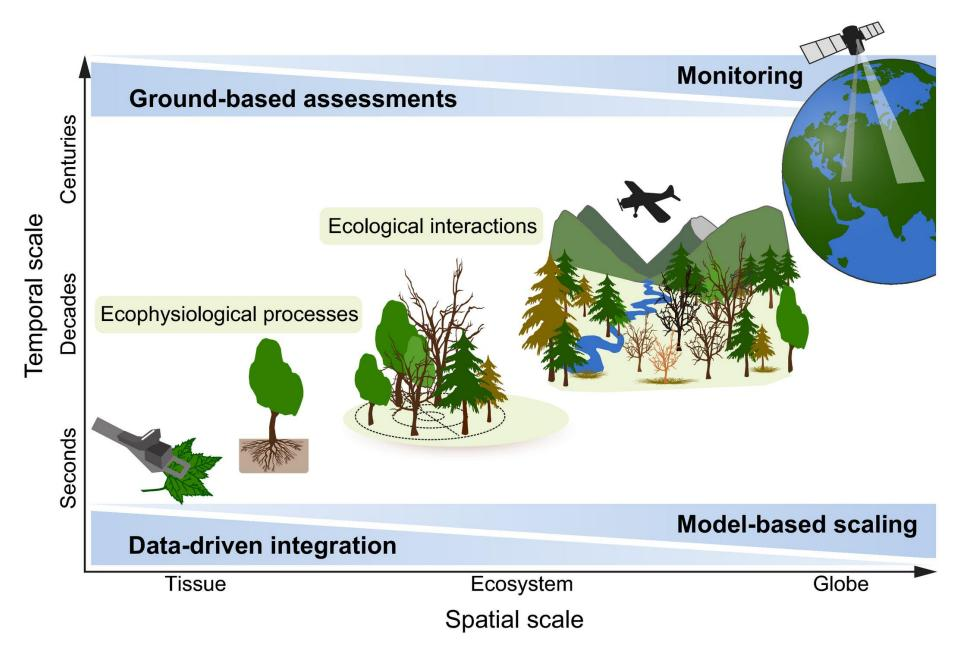


Northland active dunes 1950's

Northland active dunes 1990's





### My research questions

- 1. What are the key indicators of the threat status of active dune ecosystems, that can be sensed remotely?
- 2. What are the indicator thresholds of decline and collapse?
- 3. What are the optimal temporal and spatial scales for national monitoring of active dune ecosystems?



## Model of Ecosystem Risk Assessment

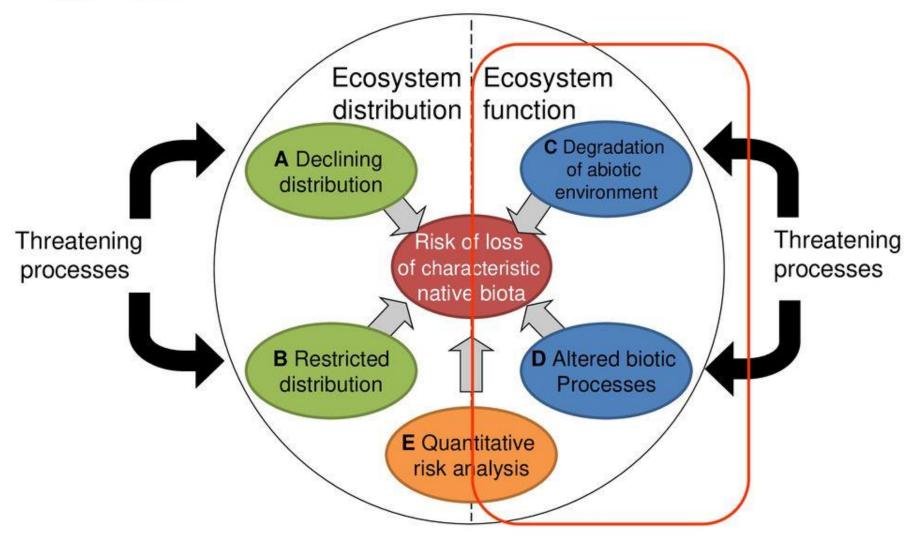


Image: Keith et al., 2013

Functional Symptoms




Image: Ministry for the Environment, 2001

#### Indicator: Vegetation cover

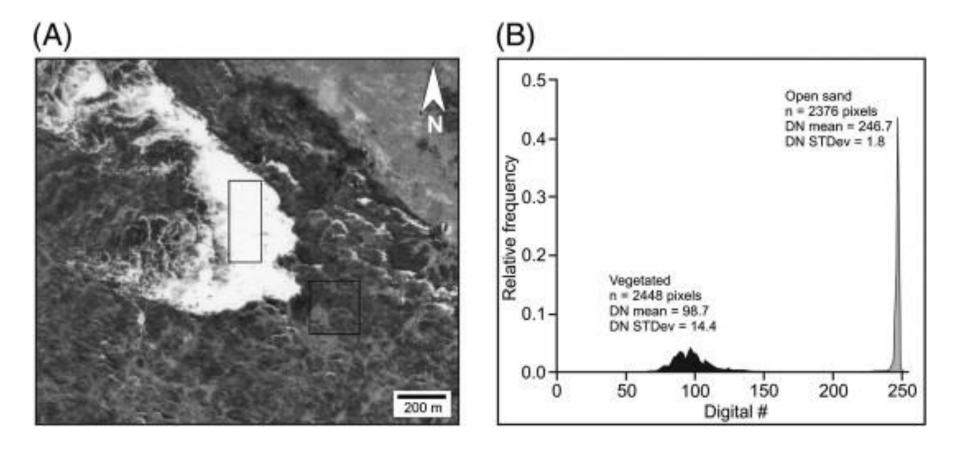


Image: Hugenholtz et al., 2012

#### Indicator: Vegetation composition




Image: Case et al., 2019

#### Indicator: Coastal squeeze

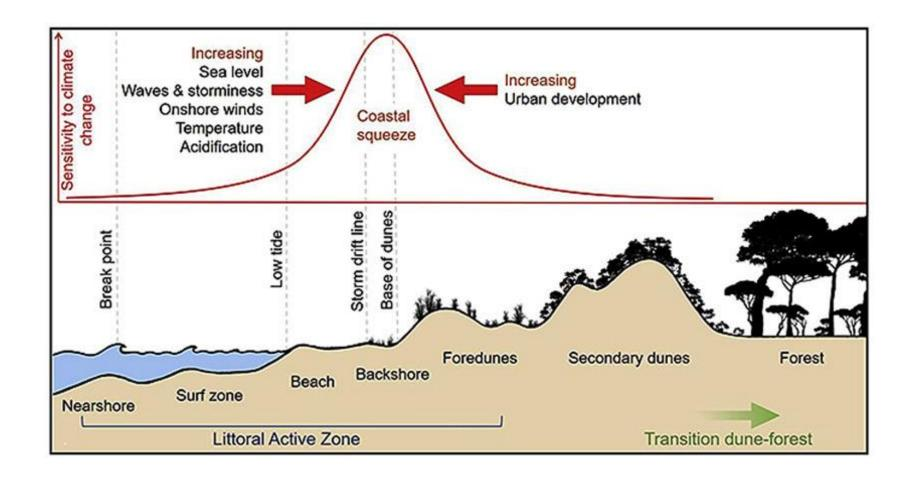
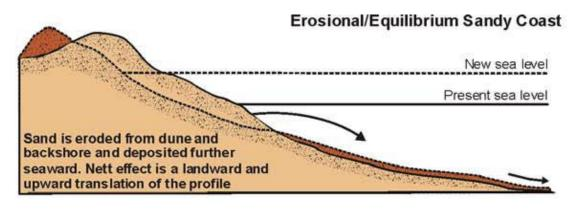


Image: Scapini et al., 2019

Questions/ chats: I'm at Catherine.ryan@aut.ac.nz

# Supplementary slides



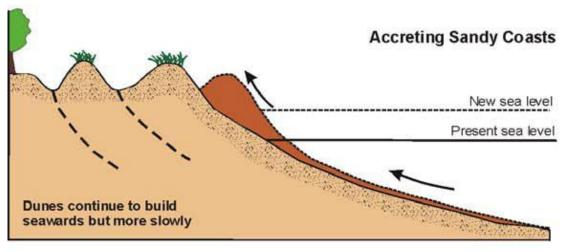


Image: MfE, 2001