## Dune Restoration Trust of New Zealand

### National Conference, 2013 Nelson – A Region of Coastal Diversity

#### Conference Presentation: Nelson Region Dunes Overview

The following presentation was given by Lynne Hall-Nelson City Council, Stephen Richards-Tasman District Council and Rob Lewis-Golden Bay Coastcare. The Dunes Trust has been given permission to make this document publically available from our website. However the information and images contained in the document belong to the presenters their organisations.

To obtain permission to use the information and/or imagery used in this document for any purpose please contact <a href="mailto:lynne.hall@ncc.govt.nz">lynne.hall@ncc.govt.nz</a> or <a href="mailto:stephen.richards@tasman.govt.nz">stephen.richards@tasman.govt.nz</a>



www.dunestrust.org.nz



## Nelson Region Dunes Overview



Lynne Hall - Nelson City Council

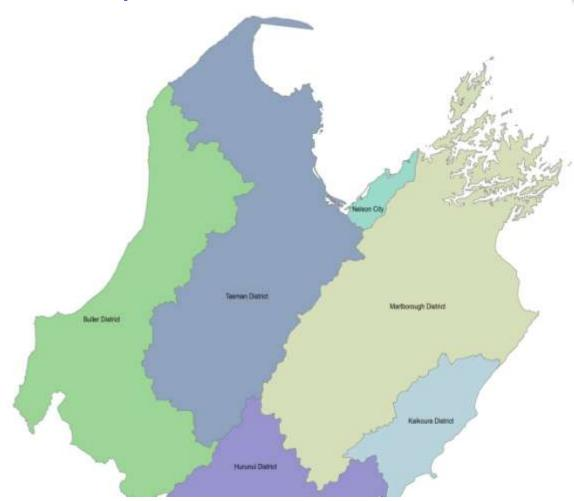
Stephen Richards - Tasman District Council

Rob Lewis - Golden Bay Coastcare



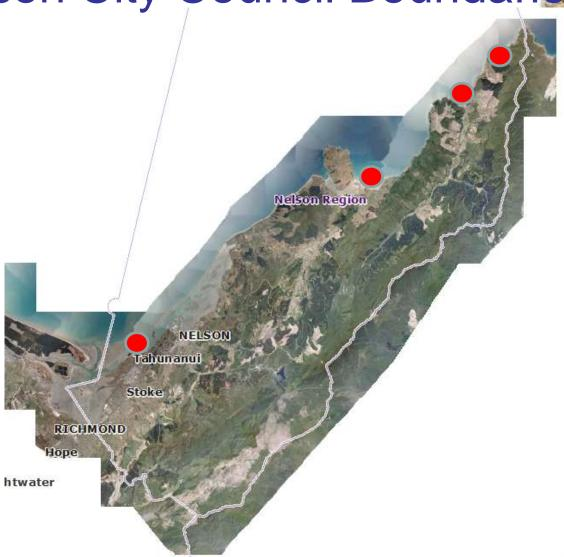


Te Tau Ihu o Te Waka a Maui Top of the South





Nelson City Council Boundaries





# Delaware Spit





## Losing the Dunes





Losing the Dunes









## Coast care












# Archaeology

ARCHAEOLOGICAL REMAINS OF MIDDENS AND RUBBISH DUMPS







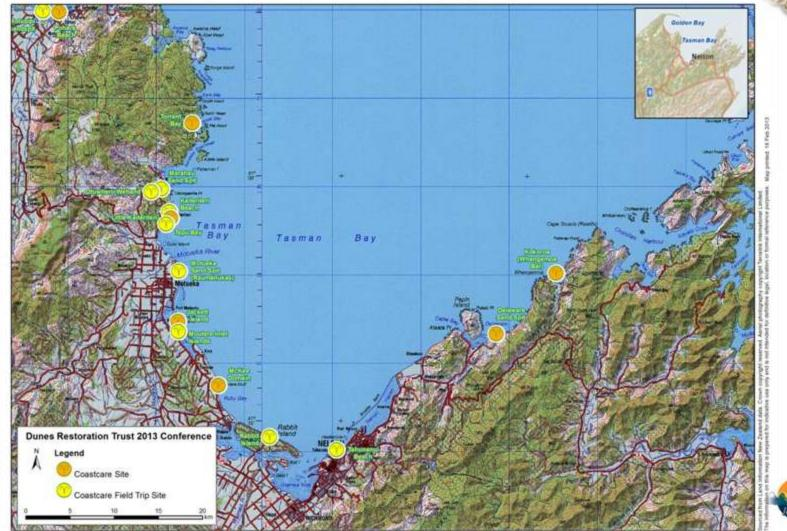
## Western Tasman Bay Coastcare Sites





#### 11 Coastcare sites between Rabbit Island and Torrent Bay

- 5 sites are led by either Doc or TDC
- 5 sites are led by community groups and supported by DOC or TDC
- 1 site is privately owned





### Rabbit Island- Moturoa

- 8.5 km long sandy beach
- 1.3km long beach front reserve
- 0.9 km coast care management led by TDC





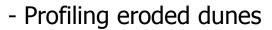
#### 2002

- Degraded sand dunes
- Broken beach accessways
- Beach front trees undermined

- 2003 trial plantings







- An Iwi monitor assisting while removing a section of chip seal road







#### June 2012

- High tide storm event eroded significant amounts of re-vegetated foredune




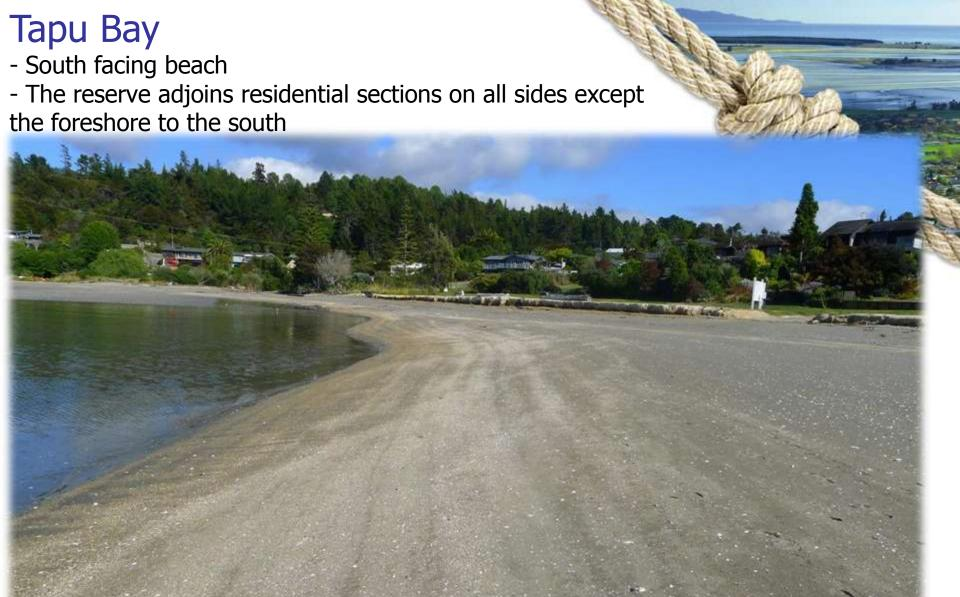



















# Little Kaiteriteri Beach - Separation Point granite sand - TDC led coastal plantings



- Works include protecting small eroded dune with fencing, plantings and accessways

- Creating view shafts through established trees



- Clearing weeds from back dune areas Wattle, Tree Lucerne, Pampas

- Replanting with lower growing coastal natives









- An enclave of privately owned land and TDC Reserve within Abel Tasman National Park

- Community Led coastcare plantings supported by







#### 2008

- Re-vegetating top of the beach with Pingao and Spinifex

- Posts and rope used to protect plantings from coastal walkway users







- Planting pingao, spinifex, coprosma acerosa on sand spit November 2012

- Sand spit plants establishing well







